Change Ref No.	Settlement / Sustainable Community Number:	Site Reference (where applicable):	Proposed Change:	Reason/Comment:
Service Ce	ntres – Lla	ndeilo / Rh	osmaen T2/2	
MACM/T2/2/a	T2/2		Amend development limits to exclude the white land.	To reflect considerations emerging through the examination. It is considered that the continued inclusion of the site would result in a lack of clarity by virtue of its scale and realistic potential to accommodate a market housing scheme of 5 or more dwellings. In this regard its inclusion as an unallocated site (white land) would impact un duly on the certainty of the Plan contributing to potential over provision of residential development.
MACM/T2/2/b	T2/2		Allocate the site for residential purposes.	To reflect considerations emerging through the examination. Site lies within development limits and has planning permission for over 5 dwellings.

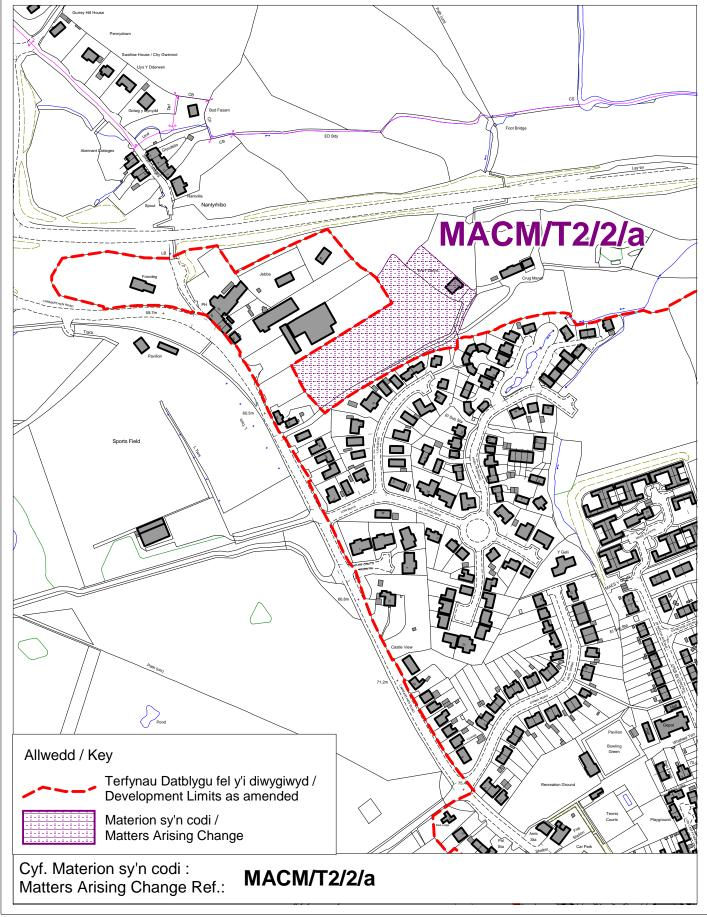
### Llandeilo T2/2

Cynllun Datblygu Lleol Adneuo Sir Caerfyrddin Carmarthenshire Deposit Local Development Plan





Ymgynghoriad Faterion sy'n codi / Matters Arising Change Consultation



### Rhosmaen, Llandeilo T2/2

Cynllun Datblygu Lleol Adneuo Sir Caerfyrddin Carmarthenshire Deposit Local Development Plan

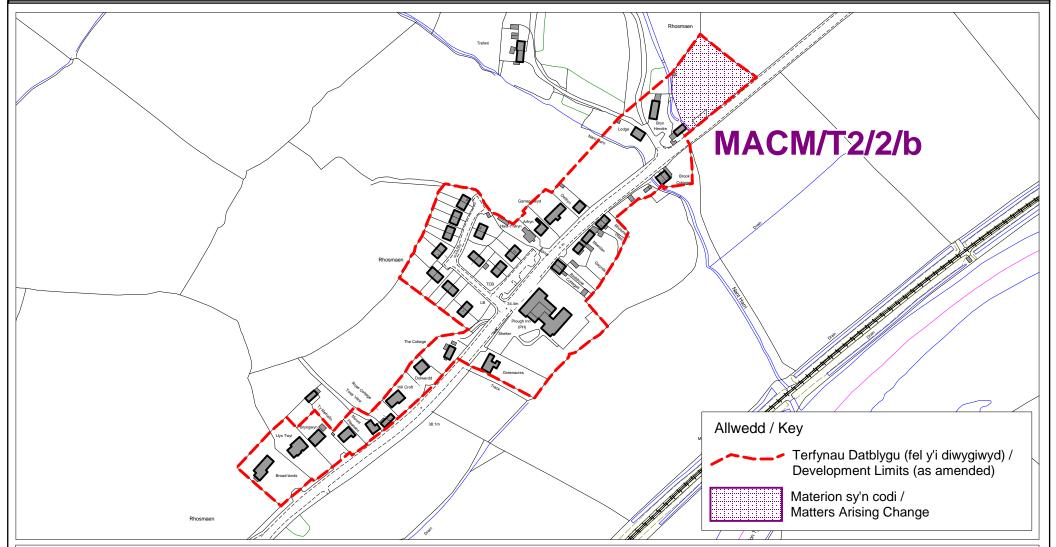
Scale 1:3500

8 Heol Spilman, Caerfyrddin, SA31 1JY Carmarthenshire County Council Regeneration & Leisure Department 8 Spilman Street, Carmarthen, SA31 1JY

Cyngor Sir Caerfyrddin, Adran Adfywio a Hamdden



Ymgynghoriad Faterion sy'n codi / Matters Arising Change Consultation



MACM/T2/2/b

Cyf. Materion sy'n codi:

Change Ref No.	Settlement / Sustainable Community Number:		Proposed Change:	Reason/Comment:
Service Ce	ntres – Lla	ndovery T	2/3	
MACM/T2/3/a	T2/3		Amend development limits to exclude the white land.	To reflect considerations emerging through the examination. It is considered that the continued inclusion of the site would result in a lack of clarity by virtue of its scale and realistic potential to accommodate a market housing scheme of 5 or more dwellings. Furthermore, the site lies within a C2 flood risk area.

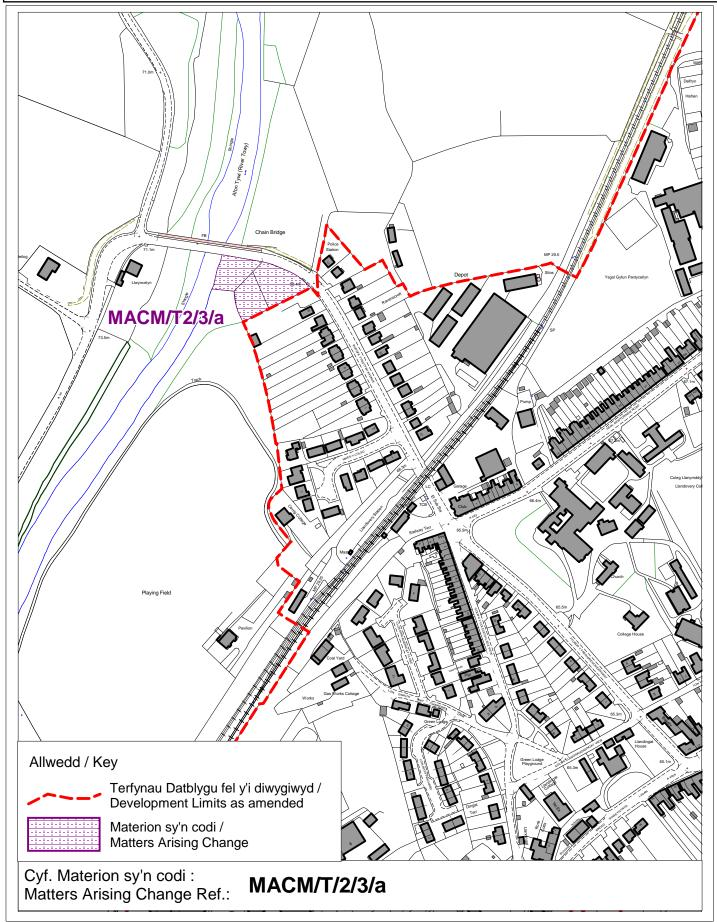
# Llandovery T2/3

Cynllun Datblygu Lleol Adneuo Sir Caerfyrddin Carmarthenshire Deposit Local Development Plan





Ymgynghoriad Faterion sy'n codi / Matters Arising Change Consultation



Change Ref No.	Settlement / Sustainable Community Number:	Site Reference (where applicable):	Proposed Change:	Reason/Comment:
Local Servi	ice Centre	s – Kidwell	y (T3/3)	
MACM/T3/3/a	T3/3		Amend development limits to exclude the white land.	To reflect considerations emerging through the examination. It is considered that the continued inclusion of the site would result in a lack of clarity by virtue of its scale and realistic potential to accommodate a market housing scheme of 5 or more dwellings. In this regard its inclusion as an unallocated site (white land) would impact unduly on the certainty of the Plan contributing to potential over provision of residential development.
MACM/T3/3/b	T3/3		Annotate the white land as existing recreation/open space.	To reflect considerations emerging through the examination. In the interests of clarity and certainty and to reflect the current established use
MACM/T3/3/c	T3/3	T3/3/E3	Delete employment allocation.	To reflect considerations emerging through the examination. There is a lack of certainty as to the deliverability of the site during the plan period.

# **Kidwelly T3/3**

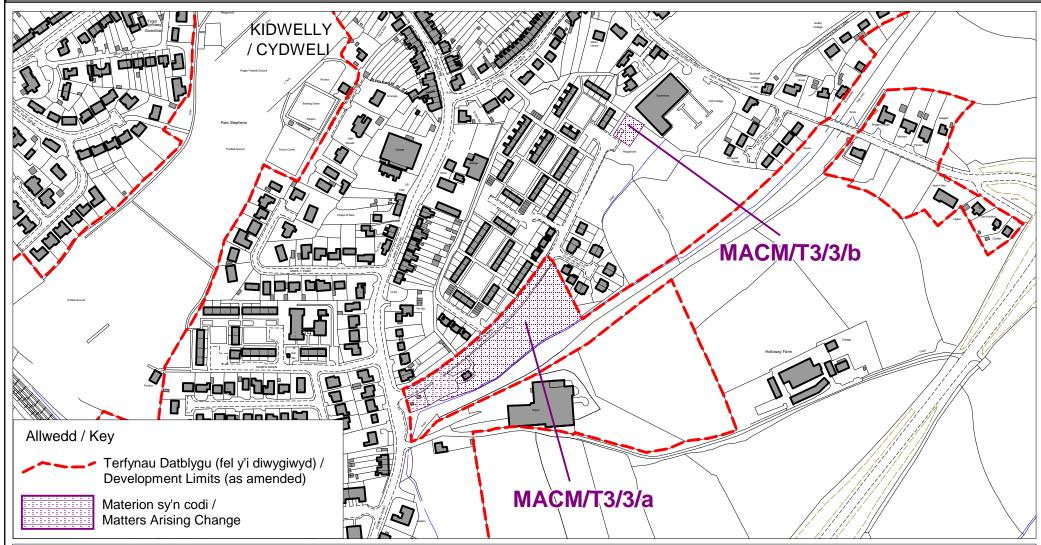
Cynllun Datblygu Lleol Adneuo Sir Caerfyrddin Carmarthenshire Deposit Local Development Plan

Ymgynghoriad Faterion sy'n codi / Matters Arising Change Consultation



Cyngor Sir Caerfyrddin, Adran Adfywio a Hamdden 8 Heol Spilman, Caerfyrddin, SA31 1JY Carmarthenshire County Council Regeneration & Leisure Department 8 Spilman Street, Carmarthen, SA31 1JY





MACM/T3/3/a,b

Cyf. Materion sy'n codi:

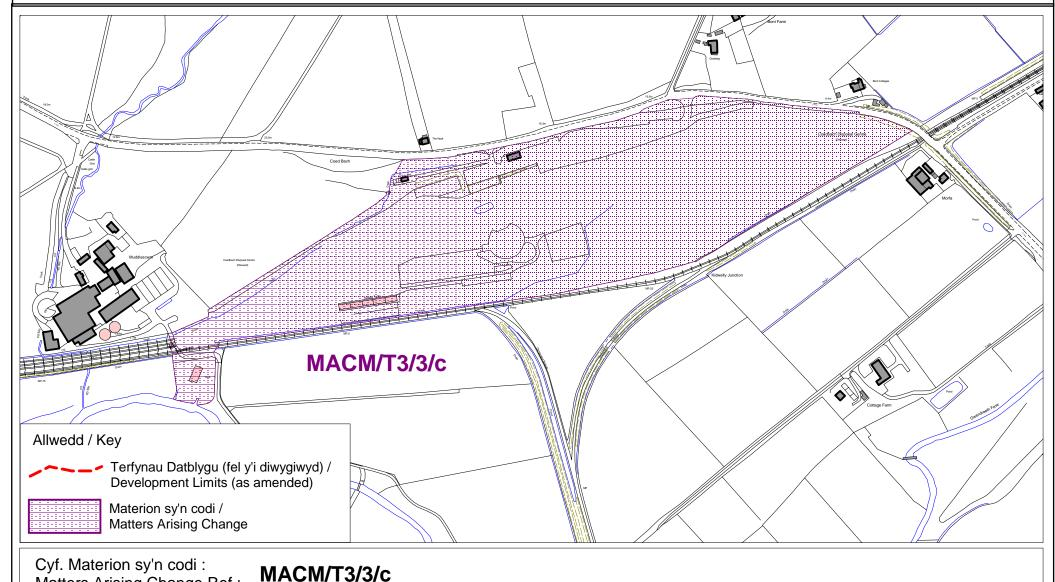
## T3/3/E3 Former Coedbach Washery

Cynllun Datblygu Lleol Adneuo Sir Caerfyrddin Carmarthenshire Deposit Local Development Plan Ymgynghoriad Faterion sy'n codi / Matters Arising Change Consultation

Scale 1:5000

Cyngor Sir Caerfyrddin, Adran Adfywio a Hamdden 8 Heol Spilman, Caerfyrddin, SA31 1JY Carmarthenshire County Council Regeneration & Leisure Department 8 Spilman Street, Carmarthen, SA31 1JY





Change Ref No.	Settlement / Sustainable Community Number:	Site Reference (where applicable):	Proposed Change:	Reason/Comment:
<b>Local Serv</b>	ice Centre	s – Trimsar	an (T3/4)	
MACM/T3/4/a	T3/4		Amend development limits to exclude the white land.	To reflect considerations emerging through the examination. It is considered that the continued inclusion of the site would result in a lack of clarity as the site has no realistic potential of being developed.
MACM/T3/4/b	T3/4		Annotate the white land as existing employment.	To reflect considerations emerging through the examination. In the interests of clarity and certainty and to reflect the current established use.

#### Trimsaran T3/4

Cynllun Datblygu Lleol Adneuo Sir Caerfyrddin Carmarthenshire Deposit Local Development Plan

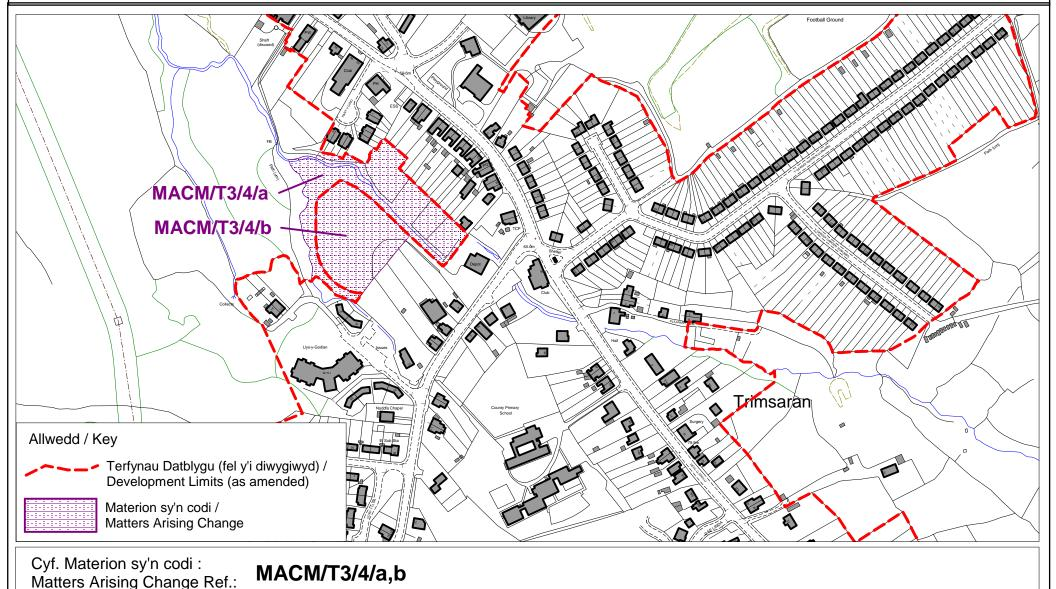
Scale 1:3500

8 Heol Spilman, Caerfyrddin, SA31 1JY Carmarthenshire County Council Regeneration & Leisure Department 8 Spilman Street, Carmarthen, SA31 1JY

Cyngor Sir Caerfyrddin, Adran Adfywio a Hamdden



Ymgynghoriad Faterion sy'n codi / Matters Arising Change Consultation



© Hawlfraint y Goron a hawliau cronfa ddata 2014 Arolwg Ordnans 100023377 © Crown copyright and database rights 2014 Ordnance Survey 100023377

Additional information: ¼ Carmarthenshire County Council Template: C:\xgapps\template\macm\_a4l.wor

Change Ref No.	Settlement / Sustainable Community Number:	Site Reference (where applicable):	Proposed Change:	Reason/Comment:
<b>Local Servi</b>	ice Centre	s – Pontyat	tes, Ponthenri (T3/5)	
MACM/T3/5/a	T3/5		Amend development limits to exclude the white land.	To reflect considerations emerging through the examination. It is considered that the continued inclusion of the site would result in a lack of clarity by virtue of its scale and realistic potential to accommodate a market housing scheme of 5 or more dwellings. In this regard its inclusion as an unallocated site (white land) would impact un duly on the certainty of the Plan contributing to potential over provision of residential development.
MACM/T3/5/b	T3/5		Amend development limits to exclude the white land.	To reflect considerations emerging through the examination. It is considered that the continued inclusion of the site would result in a lack of clarity by virtue of its scale and realistic potential to accommodate a market housing scheme of 5 or more dwellings. In this regard its inclusion as an unallocated site (white land) would impact un duly on the certainty of the Plan contributing to potential over provision of residential development.

## Pontyates T3/5

Cynllun Datblygu Lleol Adneuo Sir Caerfyrddin Carmarthenshire Deposit Local Development Plan

Scale 1:3500

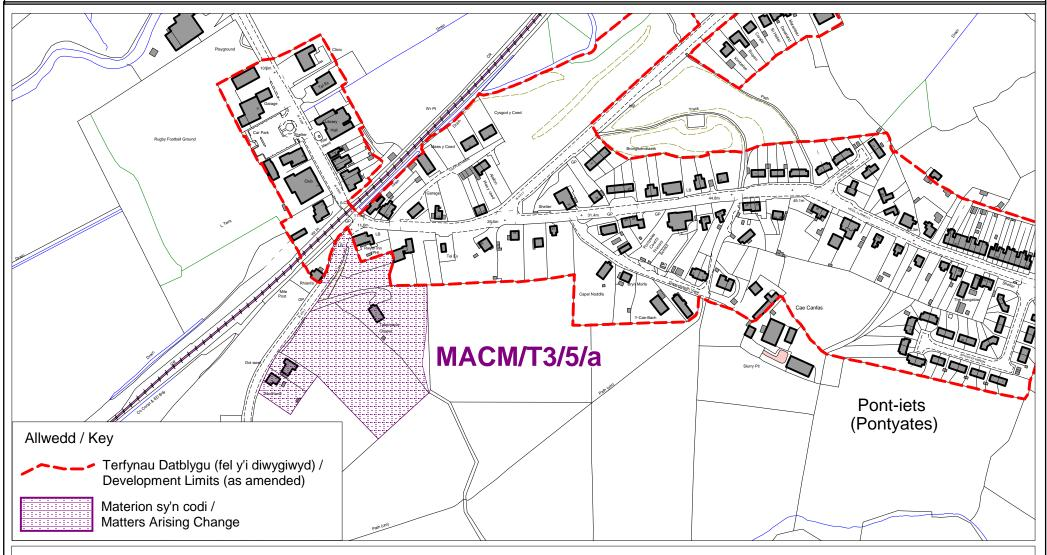
Carmarthenshire County Council Regeneration & Leisure Department 8 Spilman Street, Carmarthen, SA31 1JY

8 Heol Spilman, Caerfyrddin, SA31 1JY

Cyngor Sir Caerfyrddin, Adran Adfywio a Hamdden



Ymgynghoriad Faterion sy'n codi / Matters Arising Change Consultation



Cyf. Materion sy'n codi : Matters Arising Change Ref.:

MACM/T3/5/a

#### Ponthenri T3/5

Cynllun Datblygu Lleol Adneuo Sir Caerfyrddin Carmarthenshire Deposit Local Development Plan

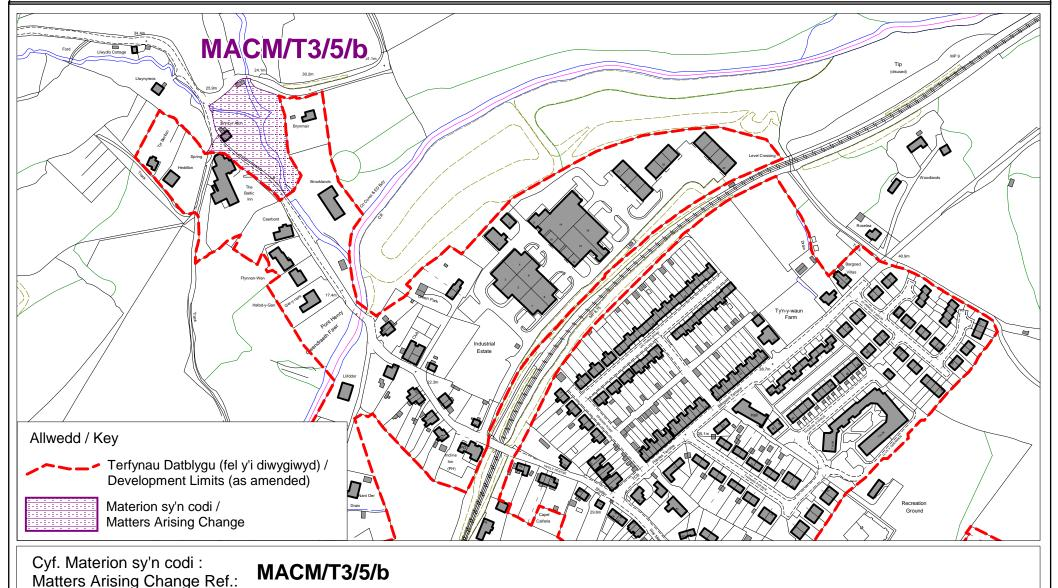
Scale 1:3500

8 Heol Spilman, Caerfyrddin, SA31 1JY
Carmarthenshire County Council
Regeneration & Leisure Department
8 Spilman Street, Carmarthen, SA31 1JY

Cyngor Sir Caerfyrddin, Adran Adfywio a Hamdden



Ymgynghoriad Faterion sy'n codi / Matters Arising Change Consultation



Change Ref No.	Settlement / Sustainable Community Number:	Site Reference (where applicable):	Proposed Change:	Reason/Comment:
<b>Local Service Cer</b>	ntres - Pontybere	m/Bancffos	felen (T3/6)	
MACM/T3/6/a	Т3/6		Amend development limits to exclude the white land.	To reflect considerations emerging through the examination. It is considered that the continued inclusion of the site would result in a lack of clarity by virtue of its scale and realistic potential to accommodate a market housing scheme of 5 or more dwellings. In this regard its inclusion as an unallocated site (white land) would impact un duly on the certainty of the Plan contributing to potential over provision of residential development.
MACM/T3/6/b	Т3/6		Amend development limits to exclude the white land.	To reflect considerations emerging through the examination. The continued inclusion of development limits would promote a disconnected pattern of development and the removal of limits from this location ensures consistency in their application.

### Pontyberem T3/6

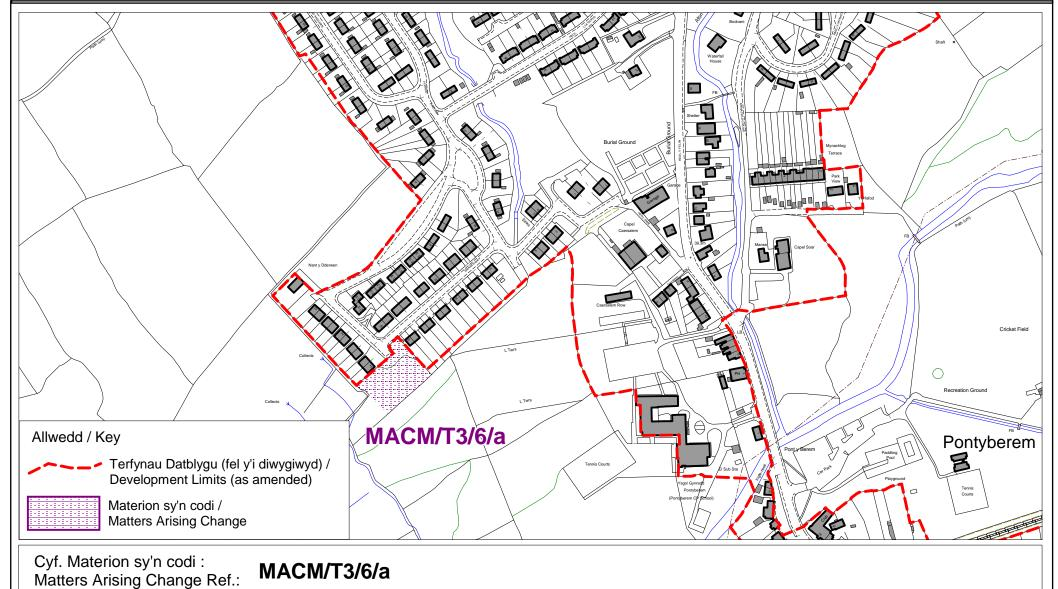
Cynllun Datblygu Lleol Adneuo Sir Caerfyrddin Carmarthenshire Deposit Local Development Plan

Ymgynghoriad Faterion sy'n codi / Matters Arising Change Consultation



Cyngor Sir Caerfyrddin, Adran Adfywio a Hamdden 8 Heol Spilman, Caerfyrddin, SA31 1JY Carmarthenshire County Council Regeneration & Leisure Department 8 Spilman Street, Carmarthen, SA31 1JY





## **Greenfield Terrace, Pontyberem T3/6**

Cynllun Datblygu Lleol Adneuo Sir Caerfyrddin Carmarthenshire Deposit Local Development Plan Ymgynghoriad Faterion sy'n codi / Matters Arising Change Consultation



Cyngor Sir Caerfyrddin, Adran Adfywio a Hamdden 8 Heol Spilman, Caerfyrddin, SA31 1JY Carmarthenshire County Council Regeneration & Leisure Department 8 Spilman Street, Carmarthen, SA31 1JY



Allwedd / Key Terfynau Datblygu (fel y'i diwygiwyd) / Development Limits (as amended) MACM/T3/6/b Materion sy'n codi / Matters Arising Change

Cyf. Materion sy'n codi : Matters Arising Change Ref.:

MACM/T3/6/b

Change Ref No.	Settlement / Sustainable Community Number:	Site Reference (where applicable):	Proposed Change:	Reason/Comment:
Local Servi	ice Centre	s – Glanam	nan/Garnant (T3/8)	
MACM/T3/8/a	T3/8		Amend development limits to exclude white land.	To reflect considerations emerging through the examination. It is considered that the continued inclusion of the site would result in a lack of clarity by virtue of its scale and realistic potential to accommodate a market housing schemes of 5 or more dwellings. In this regard its inclusion as an unallocated site (white land) would impact un duly on the certainty of the Plan contributing to potential over provision of residential development.
MACM/T3/8/b	T3/8		Amend development limits to exclude white land.	To reflect considerations emerging through the examination. It is considered that the continued inclusion of the site would result in a lack of clarity by virtue of its scale and realistic potential to accommodate a market housing schemes of 5 or more dwellings. In this regard its inclusion as an unallocated site (white land) would impact un duly on the certainty of the Plan contributing to potential over provision of residential development.
MACM/T3/8/c	T3/8		Amend development limits to exclude white land.	To reflect considerations emerging through the examination. It is considered that the continued inclusion of the site would result in a lack of clarity by virtue of its scale and realistic potential to accommodate a market housing schemes of 5 or more dwellings. In this regard its inclusion as an unallocated site (white land) would impact un duly on the certainty of the Plan contributing to potential over provision of residential development.
MACM/T3/8/d	T3/8		Amend development limits to exclude white land and areas identified as open space/recreation.	To reflect considerations emerging through the examination and to reflect the extent of the flood risk zone as contained within TAN15 Development Advice Maps. To provide additional clarity.
MACM/T3/8/e	T3/8		Amend development limits to exclude cemetery.	To reflect considerations emerging through the examination.
MACM/T3/8/f	T3/8		Amend development limits to exclude the group of houses.	To reflect considerations emerging through the examination. The continued inclusion of development limits would promote a

Carmarthenshire LDP Inspector's Report: Appendix C

	disconnected pattern of development and the removal of limits from
	this location ensures consistency in their application.

#### Glanaman T3/8

Cynllun Datblygu Lleol Adneuo Sir Caerfyrddin Carmarthenshire Deposit Local Development Plan

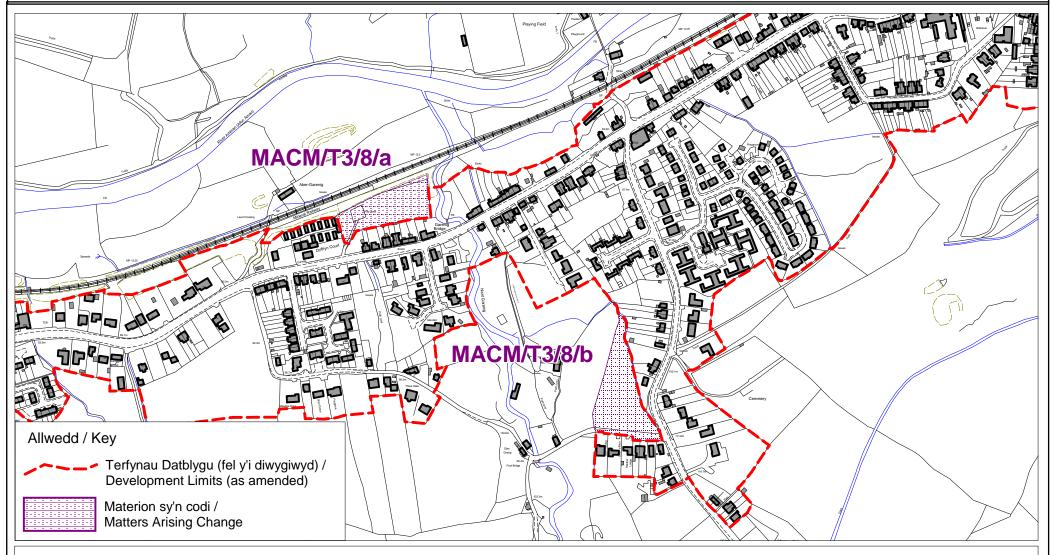
Scale 1:5000

8 Heol Spilman, Caerfyrddin, SA31 1JY
Carmarthenshire County Council
Regeneration & Leisure Department
8 Spilman Street, Carmarthen, SA31 1JY

Cyngor Sir Caerfyrddin, Adran Adfywio a Hamdden



Ymgynghoriad Faterion sy'n codi / Matters Arising Change Consultation



Cyf. Materion sy'n codi : Matters Arising Change Ref.:

MACM/T3/8/a,b

### **Garnant T3/8**

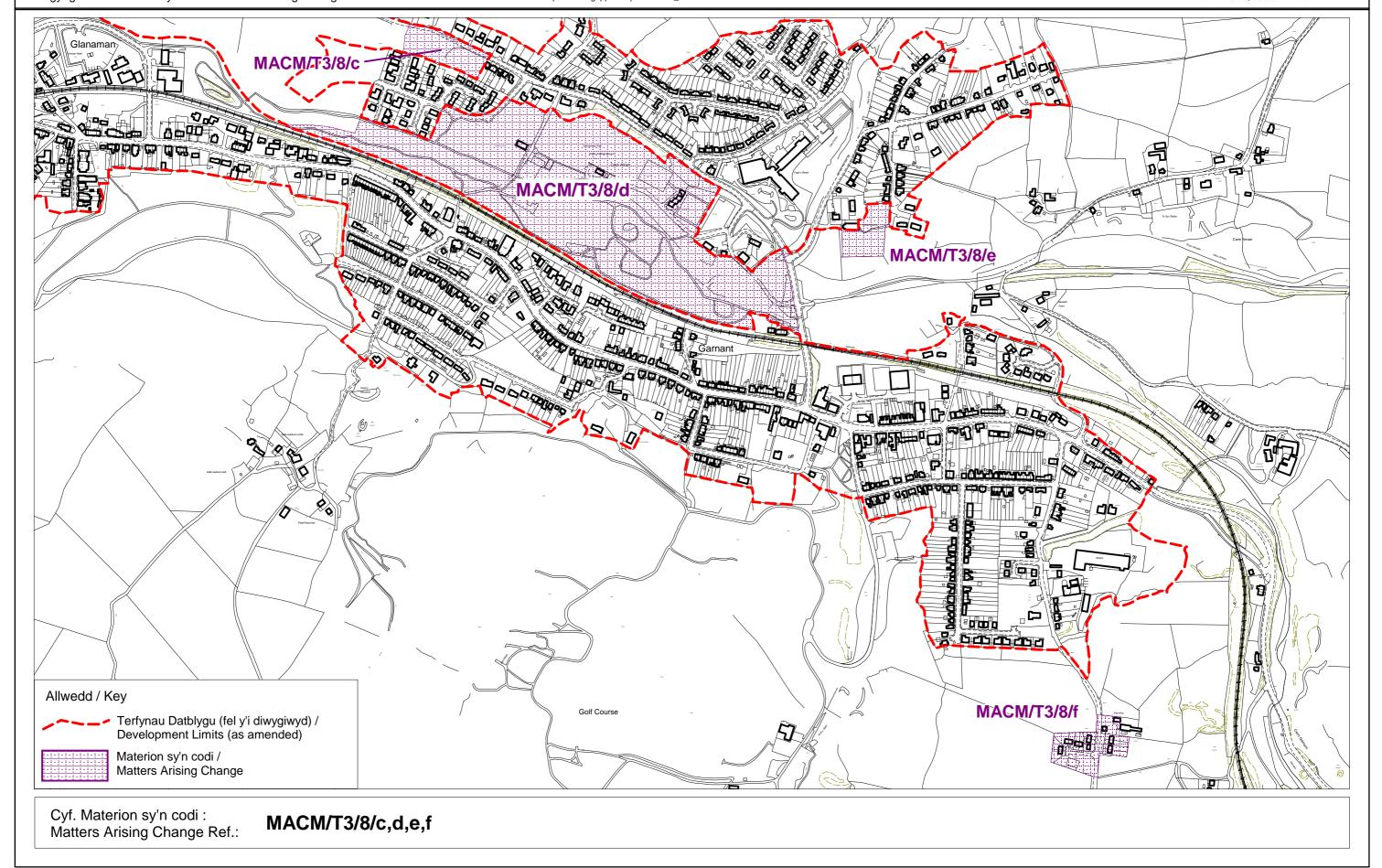
Cynllun Datblygu Lleol Adneuo Sir Caerfyrddin Carmarthenshire Deposit Local Development Plan Scale 1:6000

Cyngor Sir Caerfyrddin Adran Adfywio a Hamdden 8 Heol Spilman Caerfyrddin SA31 1JY Carmarthenshire County Council Regeneration & Leisure Department 8 Spilman Street Carmarthen SA31 1JY



Ymgynghoriad Faterion sy'n codi / Matters Arising Change Consultation

Template: C:\xgapps\template\macm\_a3l.wor



Change Ref No.	Settlement / Sustainable Community Number:	Site Reference (where applicable):	Proposed Change:	Reason/Comment:
Local Servi	ice Centre	s – Brynam	nman (T3/9)	
MACM/T3/9/a	T3/9		Amend development limits to exclude white land.	To reflect considerations emerging through the examination. It is considered that the continued inclusion of the site would result in a lack of clarity by virtue of its scale and realistic potential to accommodate a market housing schemes of 5 or more dwellings. In this regard its inclusion as an unallocated site (white land) would impact un duly on the certainty of the Plan contributing to potential over provision of residential development.
MACM/T3/9/b	T3/9		Amend development limits to exclude white land.	To reflect considerations emerging through the examination. It is considered that the continued inclusion of the site would result in a lack of clarity by virtue of its scale and realistic potential to accommodate a market housing schemes of 5 or more dwellings. In this regard its inclusion as an unallocated site (white land) would impact un duly on the certainty of the Plan contributing to potential over provision of residential development.
MACM/T3/9/c	T3/9		Amend development limits to exclude white land.	To reflect considerations emerging through the examination. It is considered that the continued inclusion of the site would result in a lack of clarity by virtue of its scale and realistic potential to accommodate a market housing schemes of 5 or more dwellings. In this regard its inclusion as an unallocated site (white land) would impact un duly on the certainty of the Plan contributing to potential over provision of residential development.
MACM/T3/9/d	T3/9	T3/9/E1	Delete employment allocation.	To reflect considerations emerging through the examination. There is a lack of certainty as to the deliverability of the site during the plan period.
MACM/T3/9/e	T3/9		Annotate land as an existing employment activity with a consequential amendment to the development limits to include the land.	To rectify the failure to identify the land as an existing employment use as a focused change to the Deposit LDP and reflect the deliberations of Council on 12/6/13. To reflect the fact that the land forms part of the curtilage of the existing employment activity.

# **Brynamman T3/9**

Cynllun Datblygu Lleol Adneuo Sir Caerfyrddin Carmarthenshire Deposit Local Development Plan Scale 1:4000

Cyngor Sir Caerfyrddin Adran Adfywio a Hamdden 8 Heol Spilman Caerfyrddin SA31 1JY Carmarthenshire County Council Regeneration & Leisure Department 8 Spilman Street Carmarthen SA31 1JY

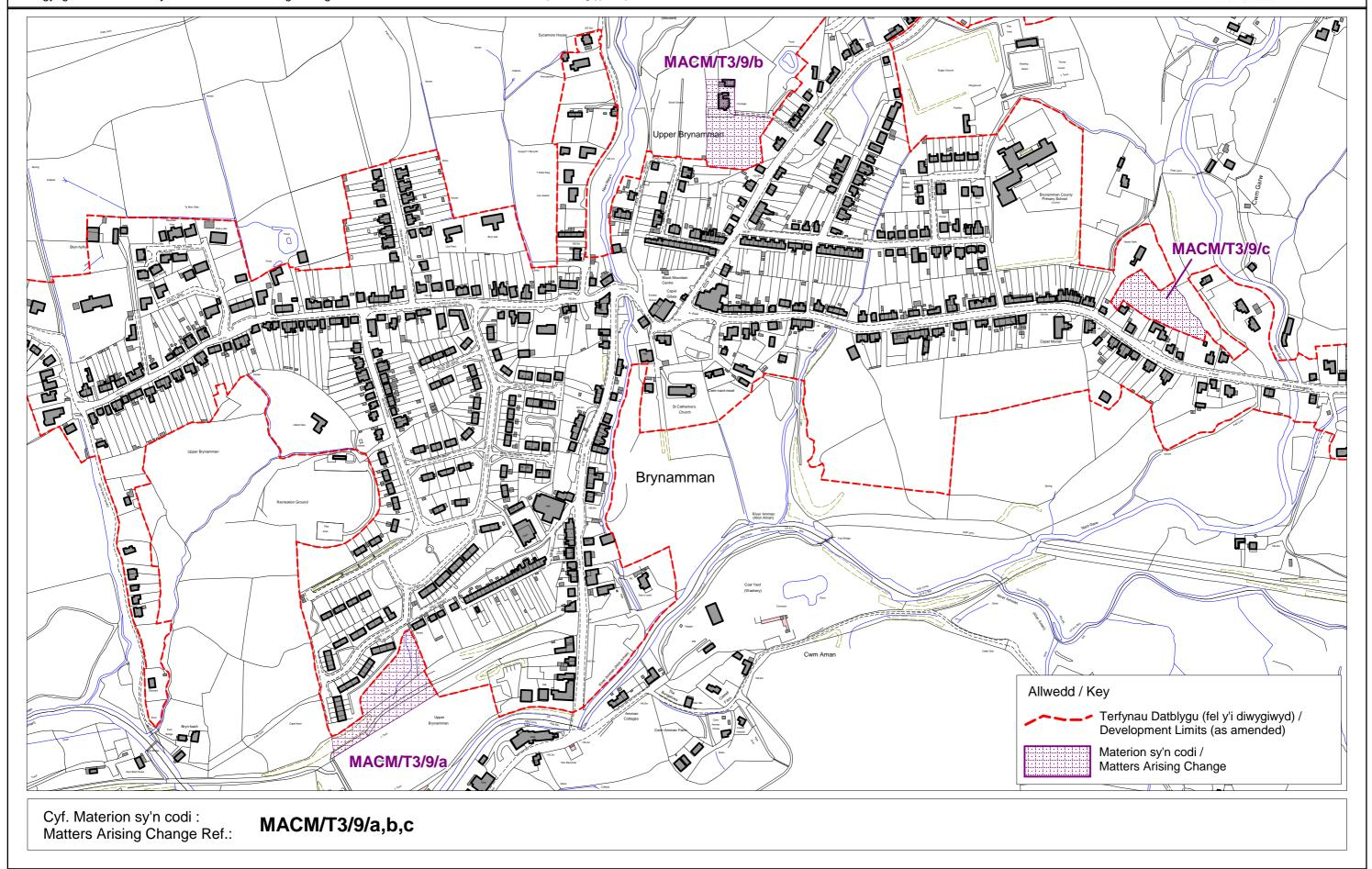


Carmarthenshire Deposit Local Development Plan

Scale 1:4000

Ymgynghoriad Faterion sy'n codi / Matters Arising Change Consultation

Template: C:\xgapps\template\macm\_a3l.wor



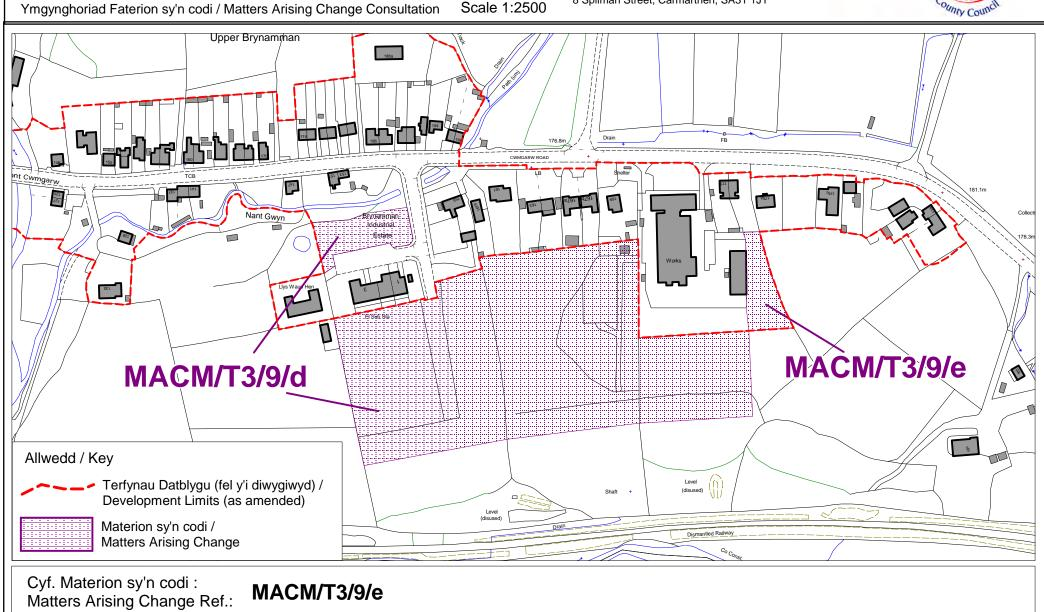
## **Brynamman T3/9**

Cynllun Datblygu Lleol Adneuo Sir Caerfyrddin Carmarthenshire Deposit Local Development Plan Scale 1:2500

Cyngor Sir Caerfyrddin, Adran Adfywio a Hamdden 8 Heol Spilman, Caerfyrddin, SA31 1JY Carmarthenshire County Council

Carmarthenshire County Council Regeneration & Leisure Department 8 Spilman Street, Carmarthen, SA31 1JY





Change Ref No.	Settlement / Sustainable Community Number:	Site Reference (where applicable):	Proposed Change:	Reason/Comment:
Local Service	ce Centres	- Llangad	og (T3/10)	
MACM/T3/10/a	T3/10		Amend development limits to exclude white land.	To reflect considerations emerging through the examination. It is considered that the continued inclusion of the site would result in a lack of clarity by virtue of its scale and realistic potential to accommodate a market housing schemes of 5 or more dwellings. In this regard its inclusion as an unallocated site (white land) would impact un duly on the certainty of the Plan contributing to potential over provision of residential development.
MACM/T3/10/b	T3/10		Annotate an area of recreation / open space.	To reflect considerations emerging through the examination. In the interests of clarity and certainty and to reflect its current established use.

# Llangadog T3/10

Cynllun Datblygu Lleol Adneuo Sir Caerfyrddin Carmarthenshire Deposit Local Development Plan

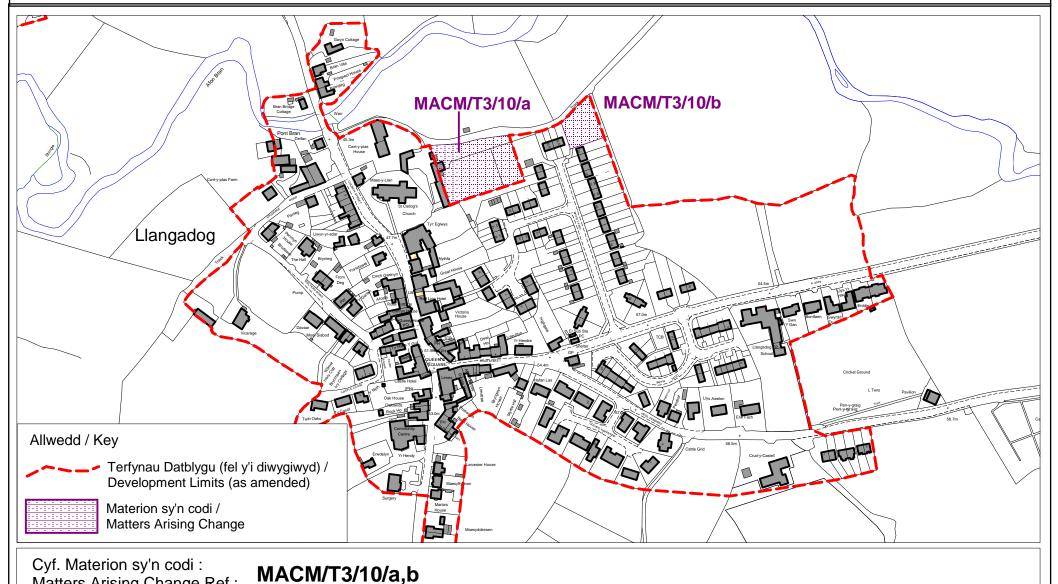
Scale 1:3500

8 Heol Spilman, Caerfyrddin, SA31 1JY Carmarthenshire County Council Regeneration & Leisure Department 8 Spilman Street, Carmarthen, SA31 1JY

Cyngor Sir Caerfyrddin, Adran Adfywio a Hamdden



Ymgynghoriad Faterion sy'n codi / Matters Arising Change Consultation



Change Ref No.	Settlement / Sustainable Community Number:	Site Reference (where applicable):	Proposed Change:	Reason/Comment:
<b>Local Servi</b>	ce Centres	- Llanyby	dder (T3/11)	
MACM/T3/11/a	T3/11		Amend the development limits to remove an area of white land.	To reflect considerations emerging through the examination. The site represents an extension behind established and defined properties, and would result in a lack of clarity by virtue of its scale and realistic potential to accommodate a market housing schemes of 5 or more dwellings. In this regard its inclusion as an unallocated site (white land) would have the potential to impact un duly on the certainty of the Plan contributing to potential over provision of residential development.

# Llanybydder T3/11

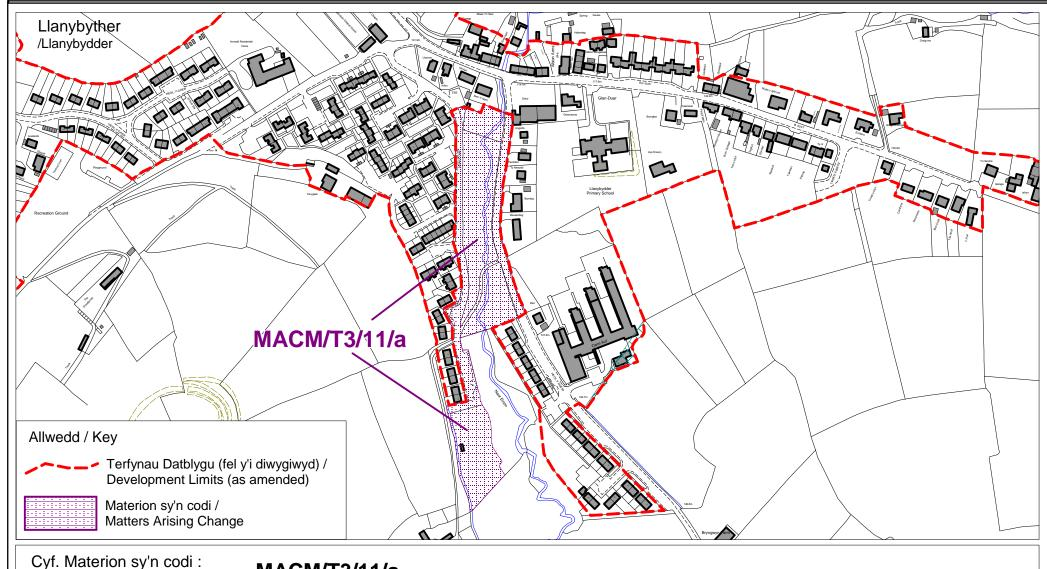
Cynllun Datblygu Lleol Adneuo Sir Caerfyrddin Carmarthenshire Deposit Local Development Plan

Ymgynghoriad Faterion sy'n codi / Matters Arising Change Consultation



Cyngor Sir Caerfyrddin, Adran Adfywio a Hamdden 8 Heol Spilman, Caerfyrddin, SA31 1JY Carmarthenshire County Council Regeneration & Leisure Department 8 Spilman Street, Carmarthen, SA31 1JY





Matters Arising Change Ref.:

MACM/T3/11/a